Open Landscape Institute The Steinhardt Museum of Natural History





















Open Landscape Institute (OLI) Goals

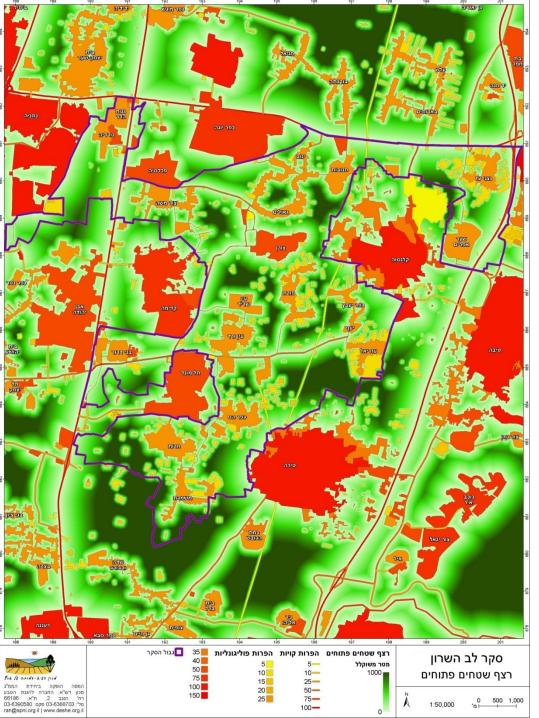




Current research fields

- 1. Multi disciplinary background for planning
- 2. Wildlife corridors planning and management
- 3. Recreation, agriculture and biodiversity management tools
- 4. Natural ecosystems management and Restoration
- 5. Ecosystem services enhancement
- 6. Streams Management and Restoration





fragmented Landscape







Agricultural dominated Landscape











רשות ניקוז קישון

מפת גושים וחלקות

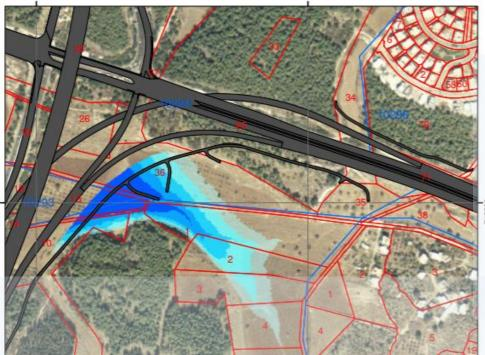
בשטח המיועד להצפה

1:5.000

מקרא: מחלף סומך המתוכנן גושים חלקות אלקות ספלס הצפה ברום 70 מטר

214000





Uri ramon, Dr. Liron Amdur, Liron Yisraeli, adv. Dana Ginosar















Flood Plains in Agricultural Areas









Recreation in agricultural areas

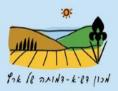








Beth Netofa Valley Natural and Caltural Landscape









How can we compensate farmers for flood damages?



Public Funded Insurance







How can we compensate farmers for flood damages?



Single payment for unlimited time







How can we reduce wildlife damages in agriculture?



Pest management rangers



How can we reduce ecosystems degredation due to agriculture? Careully Planned fencing





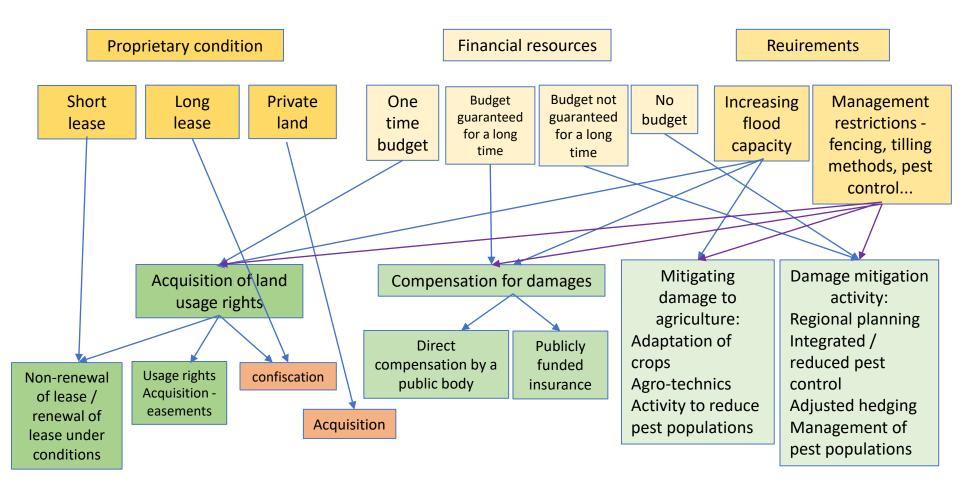


(ברמת מגשימים) – 10X20 גירית עוברת גידור ברזל בנין עם פתח עין 10X20 – (ברמת מגשימים)



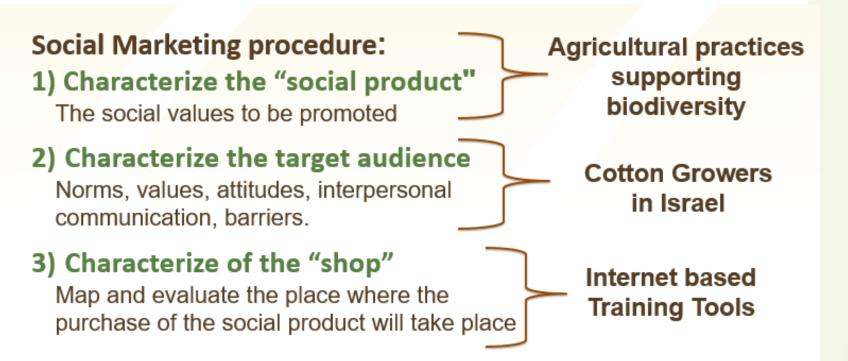


Roadmap for multi-purpose management



Social marketing of agricultural practices supporting biodiversity







Summary and unsolved issues

•voluntary cooperation - Preferred course to promote multi-functionality

 Agricultural Damage mitigation activity: Agro-technical development to adapt crops to the multi-functional conditions (e.g. flood resistance)

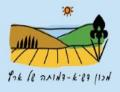






Summary and unsolved issues

- Damage to natural systems mitigation: regional planning, integrated pest control, "breathing" fencing...
- Economic viability promotes multifunctionality
- •For long term implementation Need for regulation and stable budgeting
- How to adapt Voluntary and local solutions alongside with statutory tools, land registration?

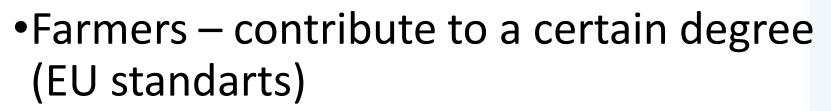






Resources for improvement?

•Win – win solutions



- Nature conservation organizations
- Ministry of Agriculture
- Direct payments for ecosystem services
- Development funds and fees







To what extent can we learn and implement methods from abroad?









(לחצו על הסמלילים למידע נוסף)

